## PENNSYLVANIA **EXPLORE PENNSYLVANIA'S CITIES AND TOWNS** THE GREAT AMERICAN GETAWAY Look for these welcome center 1 Great Lakes icons on the map below. 1-90 Westbound 5 miles east of PA/WV border ½ mile west of PA/NY border Map courtesy PA Tourism Office North East, PA 16428 Claysville, PA 15323 2 Shenango Valley 1-80 Eastbound ½ mile east of PA/OH border West Middlesex. PA 16159 Mount Morris, PA 15349 Bradford Pennsylvania's **Great Lakes** Oil City Tionesta Region Ridgway Brookville New Castle Punxsutawney Pittsburgh and Kittanning **Its Countryside**

3 Washington 1-70 Eastbound 1-70 Westbound

> 4 Laurel Highlands 1-79 Northbound 5 miles north of PA/WV border

5 Allegheny Mountains ½ miles north of PA/MD borde Warfordsburg, PA 17267

1-81 Northbound

6 Dutch Country **Brandwine Valley** I-95 Northbound 1½ miles north of PA/MD border ½ mile north of PA/DE border State Line. PA 17263 Linwood, PA 19061

7 York

I-83 Northbound

Shrewsbury, PA 17361

9 King of Prussia PA Turnpike, I-276 Westbound 2½ miles north of PA/MD border 32 miles west of PA/NJ borde King of Prussia, PA 19406

> Lehigh Valley I-78 Westbound ½ mile west of PA/NJ border Easton, PA 18042

11 Delaware Water Gap I-80, Exit 310 ½ mile west of PA/NJ border Delaware Water Gap, PA 18327

12 Gateway to Route 6 I-84, Exit 53 ½ mile west of PA/NY border

Matamoras, PA 18336

13 Endless Mountains I-81 Southbound ½ mile south of PA/NY border Great Bend, PA 18821

14 Tioga

Route 15 Southbound 7 miles south of PA/NY border Tioga, PA 16946



**NEW IN 2025!** Sideling Hill Plaza Trailhead

W PA Welcome Centers PA Turnpike (Toll Highway)

The PA Turnpike developed a new bicycle trailhead facility at the Sideling Hill Service Plaza in Taylor Township, Fulton County. The trailhead provides visitor access to a variety of trails within a 25-mile radius.

As a first-of-its-kind project for the PA Turnpike, the trailhead features a covered pavilion, bike repair and wash stations, bike racks, and picnic tables for trail users. The Sideling Hill Trailhead is accessible to both turnpike and local traffic, and will open for recreational use in the Summer of 2025.



Learn how to safely and confidently

## **NAVIGATE WORK ZONES**

**FREE** ONLINE TRAINING: Available in English and Spanish

**TAKE THE COURSE:** 

www.PennDOT.pa.gov/WorkZoneSafety



Department of Transportation



Our Commercial Driving Services Keep You Rolling.

www.visitpa.com

Whether you're a driver or an owner/operator, the PA Turnpike serves as a safe, dependable, and efficient connection, linking Pennsylvania's economy to the

broader U.S. and beyond.



**Changeable Message Signs:** Receive vital updates on emergencies, weather conditions, vehicle restrictions, and parking availability. • Real-Time Traffic Alerts: Stay informed of slowdowns, congestion, and incidents through Drivewyze's Smart Roadway Program. • 24/7 Driver Assistance: Get help with

> towing and road debris removal by Travel Info: Utilize services like

Our commercial driver services include:

Open Road Tolling: Enjoy cashless,

safe, and uninterrupted travel, which

now utilizes the Automated Vehicle

• Toll Calculator: Accurately calculate

tolls based on vehicle class and

Classification (AVC) system.

distance traveled.

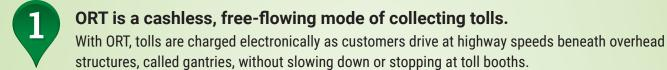
511PA for up-to-date information and real time traffic.



The PA Turnpike launched Open Road Tolling (ORT) on the mainline PA Turnpike east of Reading and the entire Northeast Extension on January 5, 2025. It will launch statewide in January 2027. Here are 10 things you need to know about ORT.



Look for this symbol on the reverse map to see the gantry locations along the PA Turnpike!



Implementation of ORT began in January 2025. On January 5, 2025, ORT launched east of Reading and along the Northeast Extension. The rest of the PA Turnpike will adopt the change in 2027.

ORT requires your E-ZPass transponder to be mounted properly. Properly mounting your E-ZPass transponder is critical for its functionality and roadway safety. A properly mounted transponder is needed to ensure that your E-ZPass is accurately read and that you are charged

Clean the area on the windshield before mounting

Remove the transponder from its packaging.

 Mount the transponder horizontally under the rear-view mirror, below shaded or black-dot areas, by pressing the suction cups against the windshield or removing the adhesive strip on the Velcro mounting strips and pressing to windshield.

ORT will standardize rates across the PA Turnpike. ORT establishes a base per-mile rate. That means customers will get a single toll per segment as opposed

to the aggregated trip toll. Here's how that will work for a typical two-axle car: • E-ZPass Customers Pay: \$.07 per mile + \$1.09 per segment (distance between interchanges).

• Toll By Plate Customers Pay: \$0.14 per mile + \$2.18 per segment.

Additional vehicle classes will pay a multiple of the E-ZPass or Toll By Plate rates.

E-ZPass and Toll By Plate Invoices will look different. E-ZPass statements or Toll By Plate invoices with travel in ORT areas will be longer to show individual charges for each gantry passed. West of the Reading Interchange, a single trip charge will be displayed based on your entry and exit. If your trip includes both ORT and traditional tolling points, your bill will list individual gantry

charges for travel east of the Reading Interchange and display a single trip for your western travel either with an entry point of T291, if you are traveling west, or an exit point of T291 if traveling east. When the entire system moves to ORT in 2027, all charges will be assessed at gantries and single trip charges will cease.

**ORT** is safer for our customers.

Once ORT is fully implemented, toll plazas will be removed and traffic lanes refined, allowing for a more natural, free traffic flow and safer driving experience. ORT reduces the need for lane switching and weaving as you enter and exit the PA Turnpike. That means less anxiety and confusion for drivers.

ORT is better for the environment.

Nonstop travel means lower vehicle exhaust emissions, less fuel use and a cleaner environment. In addition, removal of existing toll plazas and infrastructure will reduce the PA Turnpike's environmental footprint.

ORT increases mobility and accessibility. With ORT, the PA Turnpike can build new access points at a fraction of the cost and in significantly less

time than under traditional tolling, enabling new connections that enhance mobility while easing traffic at nearby interchanges and on adjoining roads. ORT helps drive economic development across Pennsylvania.

Access to the PA Turnpike has been proven to spur economic activity in communities where entry and exit points are located. ORT will make it easier and significantly less expensive for the PA Turnpike to add new entry and exit points in local municipalities.

ORT delivers what a majority of our customers want.

In our most recent survey of customers, 80% reacted positive to the implementation of ORT. Seventy percent of PA Turnpike drivers say they prefer all electronic tolling over traditional cash toll plazas. In fact, more than 86% of customers own an E-ZPass, indicating a clear preference for electronic payments.





www.PATurnpike.com/ORT



Plus, E-ZPass drivers get the lowest PA Turnpike rates, with some saving nearly 50% over







ensures a seamless tolling experience by providing a clear line of sight to read the transponder.

Scan the QR code to find out how to properly mount your E-ZPass to your windshield (below any tinting).






www.PATurnpike.com

Monday - Friday, 7am - 5pm inquiries or permit questions: For agent assistance with general

Monday - Friday, 8am - 6pm or Toll By Plate issues: For agent assistance with E-ZPass L2L9-9EL-LL8-L



TRAVEL MAP

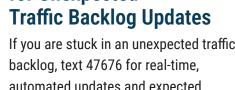




for Emergency Assistance Calls go directly to the PA Turnpike's

Traffic Operations Center where PA Turnpike radio operators and State Police are on duty 24 hours a day, everyday. The Center dispatches appropriate emergency personnel to the scene.





automated updates and expected clearance time.



for Travel Information

statewide traffic and weather information when traveling through Pennsylvania, or download the mobile app. www.511pa.com

